

NEW ZEALAND JOURNAL OF ECOLOGY

RESEARCH

Fire disturbance favours exotic species at Kaituna Wetland, Bay of Plenty

Brendon Christensen^{1*}, Paul Cashmore², Sarah Crump³ and John Hobbs⁴

¹Biodiversity Group, Department of Conservation, PO Box 1146, Rotorua 3010, New Zealand

²Operations Group, Department of Conservation, PO Box 1146, Rotorua 3010, New Zealand

³Operations Group, Department of Conservation, PO Box 743, Invercargill 9810, New Zealand

⁴12 Helena Place, Rotorua 3015, New Zealand

*Author for correspondence (Email: bchristensen@doc.govt.nz)

Published online: 24 April 2019

Abstract: Fires regularly occur in New Zealand wetlands, affecting ecological indicators and conservation values such as native plant species richness. Following a small fire at the Kaituna Wetland, Bay of Plenty, foliage cover was measured and biodiversity indices determined on eight occasions over 48 months. Visual percentage estimation of species cover in six height classes showed that grasses (especially naturalised exotic species) were early colonists, although plots were subsequently dominated by the exotic Japanese honeysuckle (*Lonicera japonica*) and the native common twig rush (*Machaerina rubiginosa*). At 48 months, there were 14 exotic vascular species in burnt plots compared to 10 in unburnt plots; conversely 10 native species were found in burnt plots, compared to 18 in unburnt plots. Mean species richness, Shannon-Weiner diversity, and total vegetation cover increased in the burnt quadrats over time, with exotic plant species having a greater relative increase in these measures than native species. Without proactive management, fire does not confer conservation benefits to the Kaituna Wetland. Disturbance events such as fires can be used as natural experiments to measure restoration and rehabilitation initiatives post-perturbation.

Keywords: Bay of Plenty, fire, Kaituna Wetland, vegetation response

Introduction

Fire brings ecological transformations, with important conservation and restoration challenges (Perry et al. 2014). These challenges, such as draining, weed invasion and fire are hastening the loss and degradation of wetlands (McGlone 2009). The palaeoenvironmental record indicates that prior to human settlement in New Zealand fire frequencies were low, except for those in lowland northern wetlands (McGlone et al. 1984; Perry et al. 2014; Battersby et al. 2017). Māorifiring of the landscape initiated new wetlands in New Zealand (McGlone 2009). Logging, fire and draining of both pristine forested wetlands and fire-transformed wetland systems by European settlers from the 19th century onwards, which greatly reduced the extent of wetlands (McGlone 2009). Most of the contemporary wildland, rural and forest fires in New Zealand occur in grassland and scrubland vegetation, and have averaged over 3000 in number, burning over 5000 ha annually (Anderson et al. 2008). Fires in wetlands now account for approximately one percent of total fires in New Zealand, both in terms of number of fires and area burned (BC unpubl. data).

Plant community succession following fire in New Zealand wetlands will often follow a predictable pattern with dominance by indigenous species maintained, though in some circumstances it can lead to alternative successional trajectories, with reduced indigenous biodiversity (Timmins 1992; Clarkson

Wildlife Management Reserve (hereafter Kaituna Wetland), Bay of Plenty, to monitor changes in vegetation cover and species richness following a fire. It was expected that: (1) there would be an initial response from exotic grass species and rhizomatous species (whether of exotic or native origin), as moderate severity fire rarely destroys rhizomes (Neary et al. 2005); and (2) that exotic species would outcompete native species over the first 4 years post-fire, to the detriment of the wetland's conservation values, such as native species richness.

1997; Johnson 2005). The investigation of multiple fires in West Coast wetland and scrub vegetation showed that fire did not confer any benefits to conservation values (indigenous

biodiversity, recreation opportunities, historic heritage),

ecological processes, or biota (Johnson 2005). While there

has been considerable research on the impact of fires on

wetland vegetation in New Zealand (Timmins 1992; Clarkson

& Stanway 1994; Clarkson 1997; McQueen & Forester 2000; Hicks et al. 2001; Johnson 2001, 2005; Norton & de Lange 2003;

Perry et al. 2014), nothing has been published on vegetation

recovery following fires in the Bay of Plenty Region. Our study

takes advantage of a recent fire event at the Lower Kaituna

Methods

Study area and fire

The Kaituna Wetland (37°45′S, 176°22′E) is in the western Bay of Plenty Region, east coast of the North Island, New Zealand (Fig. 1). It is approximately 200 ha in area, with the wetland bounded on its northern side by the Kaituna River, and by drained farmland on the others. It is predominantly a cabbage tree (*Cordyline australis*) and grey willow (*Salix cinerea*) permanent swamp forest, in a basin form (Johnson & Gerbeaux 2004), with moderate water flow and a water and soil pH of 6 (BC unpubl. data).

During mid-March 2004, several fires were illegally lit, indicated as previous fires on Figure 1. On 5 April 2004, further fires were lit, which soon spread and merged. The fire was not fully extinguished by suppression actions, and on 6 April it reignited, with the wind strengthening from the southwest (225°) in the morning to over 9 km hr⁻¹ from the west (270°), changing to a light breeze 2–6 km hr⁻¹ (225°) for most of the afternoon. Further fire suppression efforts were made, with the burn extent ending primarily at surface water. The total area burnt was approximately 1.1 ha, with a perimeter of 1.6 km.

Monitoring

Between 20 April and 7 June 2004, twelve 2×2 m plots were established systematically, with six in the burnt area

and six in the neighbouring unburnt, comparative vegetation community. Six plots in the burnt area were established within approximately one month after the fire on 20 April and 7 May 2004, and six control plots were placed in unburnt vegetation within 2 months of the fire. All plots were located at least 20 m apart unless barriers or obstacles such as open water precluded them. Each 2×2 m plot was divided into four 1 m² quadrats and were left *in-situ* for the study duration. Vegetative cover by species was estimated as a percentage at six height classes (<45 cm, 45–75 cm, 75–135 cm, 135 cm–2 m, 2–5 m, 5–12 m). The mean live plant vegetation cover was calculated as the sum of vegetation cover divided by total of height classes where live plants were present in the plots. Eight monitoring occasions occurred at 1–2, 4, 8, 12, 18, 24, 36, and 48 months after the fire.

Data analysis

At each monitoring period, we calculated the burnt and unburnt plot species origin (native or exotic) vegetation composition and foliage cover and four indices of diversity: species richness; Shannon-Weiner diversity; Shannon evenness; and Berger-Parker dominance (Magurran 1988). These measures were chosen as the use of multiple indices, both simple and complex offer improved understanding of biological interactions (Morris et al. 2014). We then assessed these differences between the initial and last monitoring periods

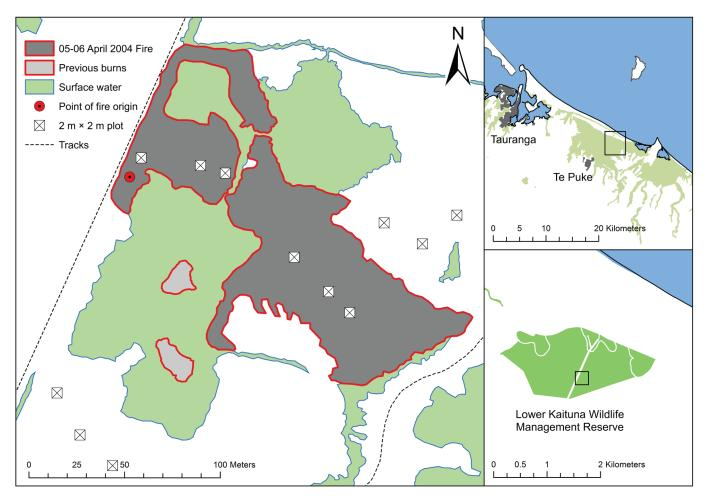


Figure 1. Fire extent 5–6 April 2004. Fires lit in March 2004 are listed as previous burns. The top insert shows the historic wetland extent (olive) within the coastal Bay of Plenty around Te Puke and Tauranga (grey urban areas), North Island, New Zealand. The bottom insert shows the Lower Kaituna Wildlife Management Reserve relative to the fire extent map.

using repeated-measures analysis of variance (ANOVA), using the statistical programme R version 3.2.5 (R Core Team 2016). The vegetation composition and foliage cover and the four indices of diversity were used as the response variables, and the burnt and unburnt comparison (the fire treatment) as the predictor variable. No multiple test corrections were applied. The relationships between these variables were also investigated. All data were tested for normality using the Shapiro-Wilk test.

Results

Immediate impacts of fire

The effects of the burn were examined the day after the fire, with further notes made at the time of the first monitoring occasion on 6 May 2004. Nearer the origin of the fire, the major effects were on sedge understorey species such as Machaerina spp. and *Carex* spp., which were burnt almost entirely to their leaf bases. The lower halves (2 m) of the canopy trees such as cabbage trees were burnt, with sub-canopy species such as Phormium tenax and Coprosma propingua partially burnt (Fig. 2). The burn edges were still distinct after one month, extending to the open water edge. Fire fingers approx. 2-25 m in length were present on the fire's southern flank, indicating occasional and localized wind changes (22.5°-325°) (Viegas 2004).

General trends and diversity indices

The fire reduced the native species richness count as compared to the exotic species (Fig. 3). At 48 months: the exotic species numbers in the burnt area (14) was 140% of the comparative unburnt plots (10); the native species numbers in the burnt area (10) was 56% of the comparative unburnt plots (18). Species richness, evenness and diversity of native species origin, and total live foliage cover (sum of cover over all height classes) showed significant interactions between the fire treatment (burnt and unburnt areas) and time (Table 1). Mean species richness (\pm standard error) in the burnt quadrats increased by 2 ± 0.35 , and 5.17 ± 0.41 for native and exotic species respectively, whereas there was little change in mean species richness within the unburnt quadrats. Evenness and diversity of exotics showed a statistically significant interaction between the fire treatment and time. Mean evenness in the burnt quadrats decreased for both native and exotic species, whereas the decrease in mean evenness within the unburnt quadrats was minimal. Mean diversity (± standard error)

Figure 2. Photograph (07/04/2004) of wildfire effect on vegetation, showing burnt bases of cabbage trees (Cordyline australis).



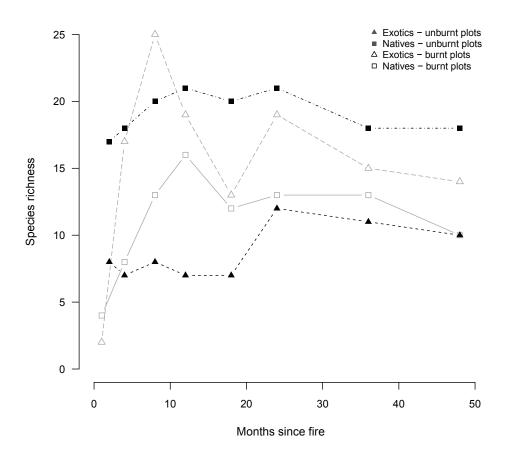


Figure 3. Exotic and native plant species richness at eight intervals over 48 months after fire at the Kaituna Wetland.

Table 1. Mean diversity indices and vegetation cover (\pm standard error) at 1st measure and last measure (8th) after fire, with repeated-measures ANOVA *p* values.

Index	Species origin	Comparison	1 st measure	8 th measure	p		
					fire	time	time*fire
Species richness	Native	Burnt Unburnt	$\begin{array}{c} 0.958 \pm 0.165 \\ 3.875 \pm 0.331 \end{array}$	$\begin{array}{c} 2.958 \pm 0.310 \\ 3.957 \pm 0.451 \end{array}$	< 0.001	< 0.001	0.004
	Exotic	Burnt Unburnt	$\begin{array}{c} 0.083 \pm 0.058 \\ 2.167 \pm 0.222 \end{array}$	$\begin{array}{c} 5.250 \pm 0.404 \\ 2.957 \pm 0.204 \end{array}$	< 0.001	< 0.001	< 0.001
Evenness	Native	Burnt Unburnt	$\begin{array}{c} 0.918 \pm 0.038 \\ 0.686 \pm 0.044 \end{array}$	$\begin{array}{c} 0.519 \pm 0.052 \\ 0.601 \pm 0.062 \end{array}$	< 0.001	< 0.001	< 0.001
	Exotic	Burnt Unburnt	$\begin{array}{c} 1.000 \pm 0.000 \\ 0.743 \pm 0.056 \end{array}$	$\begin{array}{c} 0.488 \pm 0.042 \\ 0.456 \pm 0.057 \end{array}$	0.001	< 0.001	0.060
Dominance	Native	Burnt Unburnt	$\begin{array}{c} 0.859 \pm 0.038 \\ 0.571 \pm 0.036 \end{array}$	$\begin{array}{c} 0.743 \pm 0.040 \\ 0.583 \pm 0.047 \end{array}$	< 0.001	0.169	0.201
	Exotic	Burnt Unburnt	$\begin{array}{c} 0.833 \pm 0.059 \\ 0.770 \pm 0.044 \end{array}$	$\begin{array}{c} 0.606 \pm 0.048 \\ 0.743 \pm 0.032 \end{array}$	< 0.001	0.325	0.563
Diversity	Native	Burnt Unburnt	$\begin{array}{c} 0.248 \pm 0.060 \\ 0.987 \pm 0.084 \end{array}$	$\begin{array}{c} 0.613 \pm 0.075 \\ 0.901 \pm 0.101 \end{array}$	< 0.001	0.017	0.008
	Exotic	Burnt Unburnt	$\begin{array}{c} 0.000 \pm 0.000 \\ 0.482 \pm 0.084 \end{array}$	$\begin{array}{c} 1.040 \pm 0.217 \\ 0.611 \pm 0.063 \end{array}$	< 0.001	0.008	0.647
Total cover	Native	Burnt Unburnt	$\begin{array}{c} 2.729 \pm 0.848 \\ 169.1 \pm 15.82 \end{array}$	$122.5 \pm 21.93 \\ 125.3 \pm 25.26$	< 0.001	0.002	< 0.001
	Exotic	Burnt Unburnt	$\begin{array}{c} 0.625 \pm 0.458 \\ 112.0 \pm 9.114 \end{array}$	87.17 ± 8.773 95.65 ± 10.73	0.004	< 0.001	< 0.001

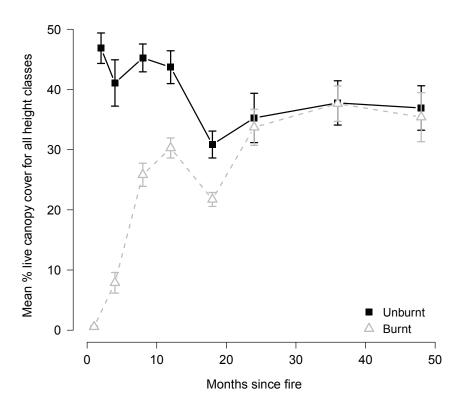
increased in the burnt quadrats by 0.41 ± 0.10 , and 1.04 ± 0.11 for native and exotic species respectively. Dominance showed a statistically significant fire effect for both native and exotic species, although not over time. Total live foliage cover (i.e. summed for all height classes, \pm standard error) increased in the burnt quadrats: 120 ± 22.4 , and 86.5 ± 9.12 for native and exotic species respectively, whereas the decrease in total live foliage cover in the unburnt quadrats was small: 49.1 ± 30.0 , and 16.3 ± 14.1 for native and exotic species, respectively. Mean live vegetation foliage cover across all height classes in the burnt area steadily rose from one percent to 100% relative to the comparative unburnt areas, becoming similar across treatments at 24 months onwards (Fig. 4).

Vegetation response and comparison

There was a steady increase in the native species vegetation cover, and a relatively quick recovery in exotic vegetation cover over the 48 months (Fig. 5). Key differences found in the exotic vegetation cover for all height classes between the two sets of plots were: the large initial growth of Yorkshire fog (*Holcus lanatus*), and then its decline; the decrease in grey willow (*Salix cinerea*); and the increase in sallow sedge (*Carex lurida*) and Japanese honeysuckle (*Lonicera japonica*). Differences in native vegetation cover for all height classes were: an increase in common twig rush (*Machaerina rubiginosa*); towards the end of the study an increase in cover of *Coprosma propinqua*; and a steady increase in cabbage tree (*Cordyline australis*) and kiokio (*Parablechnum novae-zelandiae*).

Discussion

There are around 4000 rural fires per year in New Zealand (Christensen 2014), with 546 fires burning over 2000 ha in wetlands between 2000 and 2016 (BC unpubl. data). Despite the



5

number of fires occurring in wetlands, the scientific literature on wetland vegetation response to fire is limited. Even more limited is research on the impact of fire on swamp forest such as that at the Kaituna Wetland. Our study has helped fill this knowledge gap by showing that grasses (especially naturalized exotic species) were early colonists following the fire, and that the burnt area became dominated by Japanese honeysuckle (*Lonicera japonica*) and common twig rush (*Machaerina rubiginosa*), with the relative exotic species richness and diversity having a greater increase than that of the native species by 48 months post-fire.

The rapid recovery of Machaerina spp. is a common occurrence following fires in wetlands and bogs (Perry et al. 2014), and in this study Machaerina rubiginosa (a rhizomatous sedge) reached its peak cover (>19%) at the last measure 48 months, and was greater than the unburnt comparison area from 24 months onwards. Rhizomatous and exotic species responded early, and in terms of total species numbers, exotic species outcompeted native species by the end of the monitoring programme. Similar to the study of Johnson (2005) of wetland and scrub vegetation in Southland, Otago, and Westland, this study of Kaituna Wetland indicates that fire did not confer benefits to the wetland's botanical conservation values, i.e. the native flora, within 48 months after the fire, apart from the increase in Machaerina rubiginosa, and the decrease of the Salix cinerea numbers and cover. Monitoring the change of native and exotic plant species is of conservation interest, particularly ongoing observations of any exotic pests and (threatened) native populations, although further studies in the ecological integrity and history of the wetland would be of general scientific value. Because of the limited spatial scope of this study, we are unable to extrapolate our specific results beyond the Kaituna Wetland. However, some general management implications can be applied to the wider issue of wetland fires in terms of conservation.

> Figure 4. Mean live percentage foliage cover (with standard error bars) for all height classes and all species in vegetation plots for both burnt and unburnt areas over 48 months at the Kaituna Wetland.

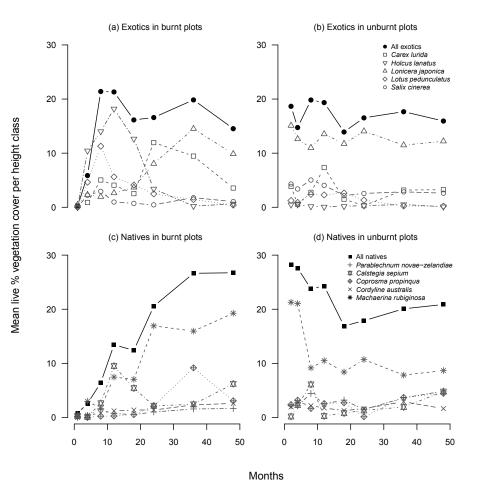


Figure 5. Mean live percentage vegetation cover for the 10 most abundant plant species over 48 months after fire at the Kaituna Wetland.

Management implications

After fires in Northland gumland wetlands, weeds increased and were considered likely to remain (McQueen & Forester 2000), though Clarkson et al. (2011) note that rare species such as light-requiring orchids also established and survived because of the newly opened habitat. Post-fire dynamics at the Kaituna Wetland suggest that fire is not beneficial for the native vegetation assemblage present in the 4 years post-fire. While no specific restoration objectives are currently published for the Kaituna Wetland, it is recommended that unsupervised fires in this location should be prevented, responded to and controlled as quickly as possible, as per Johnson's (2001, 2005) recommendations for wetlands and scrub sites in Southland, Otago, and Westland.

In addition, an important question arises: what is the long-term post-fire vegetation response following fires? For the Kaituna Wetland, as there is no ongoing monitoring, we suggest that DOC, Eastern Region Fish & Game, and the Bay of Plenty Regional Council consider establishment of permanent vegetation monitoring plots (ideally with fire-proof plot markers) throughout the wetland. In addition, we support the incorporation of Driscoll et al.'s (2010) recommendation of building implementation capacity for natural experiments following such wildfire events. Such activities may include the testing of active rehabilitation (e.g. planting, seeding, transplanting; Clarkson et al. 2017) vs natural i.e. passive restoration. Local native seeds could be stored to speed up ecosystem recovery following other major disturbances in the future.

Acknowledgements

We gratefully acknowledge Chris Hodder who suggested this investigation, and Toni Twyford who managed the initial DOC fire response and kept records of actions and site conditions. Chris Hodder, Alissa Woods, Kate McKnutt, and David Hunt accompanied and helped the monitoring team on individual days over the duration of this study. This work was improved by useful comments and suggestions from David Havell, Toni Twyford, Tim Curran, and two anonymous reviewers.

References

- Anderson SA, Doherty JJ, Pearce HG 2008. Wildfires in New Zealand from 1991 to 2007. New Zealand Journal of Forestry 53: 19–22.
- Battersby PF, Wilmshurst JM, Curran TJ, McGlone MS, Perry GL 2017. Exploring fire adaptation in a land with little fire: serotiny in *Leptospermum scoparium* (Myrtaceae). Journal of Biogeography 44: 1306–1318.
- Christensen BR 2014. Technological advances in rural fire management: use of organizational knowledge and simple economic analysis. Masters of Professional Studies Dissertation. Lincoln, Lincoln University. 60 p.
- Clarkson BR 1997. Vegetation recovery following fire in two Waikato peatlands at Whangamarino and Moanatuatua, New Zealand. New Zealand Journal of Botany 35: 167–179.

- Clarkson BR, Stanway EA 1994. Vegetation recovery following fire in the Whangamarino wetland. Science & Research Series No. 73. Wellington, Department of Conservation. 28 p.
- Clarkson BR, Smale MC, Williams PA, Wiser SK, Buxton RP 2011. Drainage, soil fertility and fire frequency determine composition and structure of gumland heaths in northern New Zealand. New Zealand Journal of Ecology 35: 96–113.
- Clarkson B, Whinam J, Good R, Watts C 2017. Restoration of Sphagnum and restiad peatlands in Australia and New Zealand reveals similar approaches. Restoration Ecology 25: 301–311.
- Driscoll DA, Lindenmayer DB, Bennett AF, Bode M, Bradstock RA, Cary GF, Clarke MF, Dexter N, Fensham R, Friend G, Gill M, James S, Kay G, Keith DA, MacGregor C, Russell-Smiths J, Salt D, Watson JEM, Williams RJ, York A 2010. Fire management for biodiversity conservation: key research questions and our capacity to answer them. Biological Conservation 143: 1928–1939.
- Hicks DL, Campbell DJ, Atkinson IAE 2001. Options for managing the Kaimaumau wetland, Northland, New Zealand. Science for Conservation 155. Wellington, Department of Conservation. 75 p.
- Johnson PN 2001. Vegetation recovery after fire on a southern New Zealand peatland. New Zealand Journal of Botany 39: 251–267.
- Johnson PN 2005. Fire in wetlands and scrub vegetation: studies in Southland, Otago, and Westland. Research & Development Series 215. Wellington, Department of Conservation. 42 p.
- Johnson PN, Gerbeaux P 2004. Wetland types in New Zealand. Wellington, Department of Conservation. 184 p.
- McGlone MS 2009. Postglacial history of New Zealand wetlands and implications for their conservation. New Zealand Journal of Ecology 33: 1–23.

Editorial board member: Tim Curran Received 13 October 2017; accepted 27 March 2019

- McGlone MS, Nelson CS, Todd AJ 1984. Vegetation history and environmental significance of pre-peat and surficial peat deposits at Ohinewai, Lower Waikato lowland. Journal of the Royal Society of New Zealand 14: 233–244.
- McQueen J, Forester L 2000. Succession in the Kaimaumau gumland, Northland, New Zealand, following fire. Conservation Advisory Science Notes 280. Wellington, Department of Conservation. 33 p.
- Magurran AE 1988. Ecological diversity and its measurement. Princeton, New Jersey, Princeton University Press. 179 p.
- Morris EK, Caruso T, Buscot F, Fischer M, Hancock C, Maier TS, Meiners T, Müller C, Obermaier E, Prati D, Socher SA 2014. Choosing and using diversity indices: insights for ecological applications from the German biodiversity exploratories. Ecology and Evolution 4: 3514–3524.
- Neary DG, Ryan KC, DeBano LF 2005. Wildland fire in ecosystems: effects of fire on soils and water. General Technical Report 42 (Vol 4). Ogden, UT, USA, US Department of Agriculture, Forest Service, Rocky Mountain Research Station. 250 p.
- Norton DA, de Lange PJ 2003. Fire and vegetation in a temperate peat bog: implications for the management of threatened species. Conservation Biology 17: 138–148.
- Perry GL, Wilmshurst JM, McGlone MS 2014. Ecology and long-term history of fire in New Zealand. New Zealand Journal of Ecology 38: 157–176.
- R Core Team 2016. R: a language and environment for statistical computing. Vienna, Austria, R Foundation for Statistical Computing. https://www.R-project.org/.
- Timmins S 1992. Wetland vegetation recovery after fire: Eweburn Bog, Te Anau, New Zealand. New Zealand Journal of Botany 30: 383–399.
- Viegas DX 2004. Slope and wind effects on fire propagation. International Journal of Wildland Fire 13: 143–156.